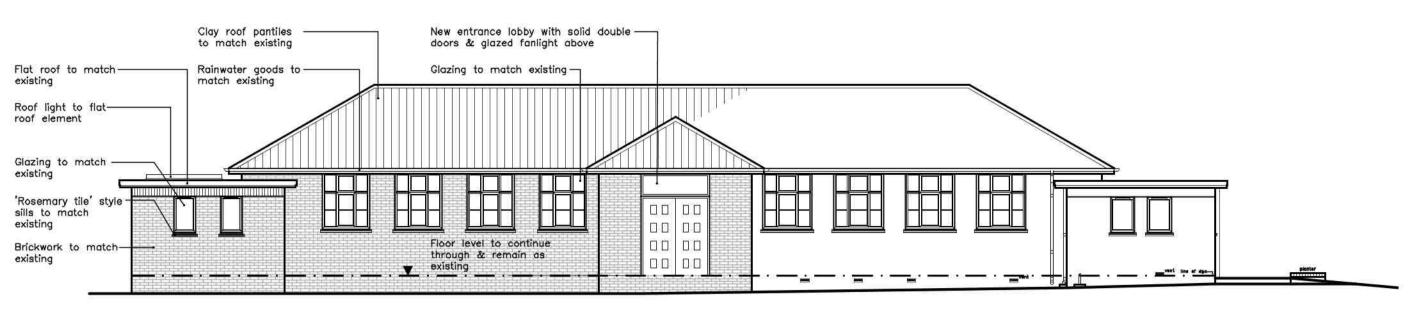
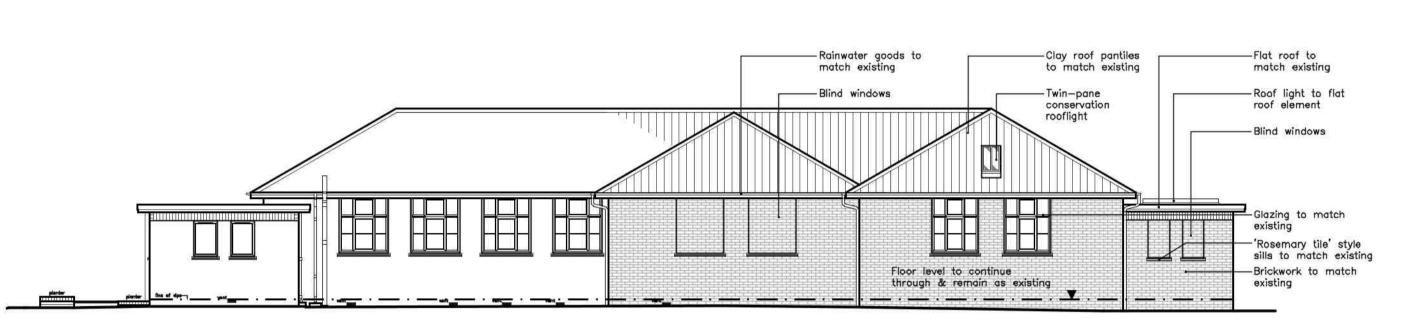
## FRONT (NORTH) ELEVATION AS PROPOSED

SCALE 1:100



## SIDE (EAST) ELEVATION AS PROPOSED SCALE 1:100

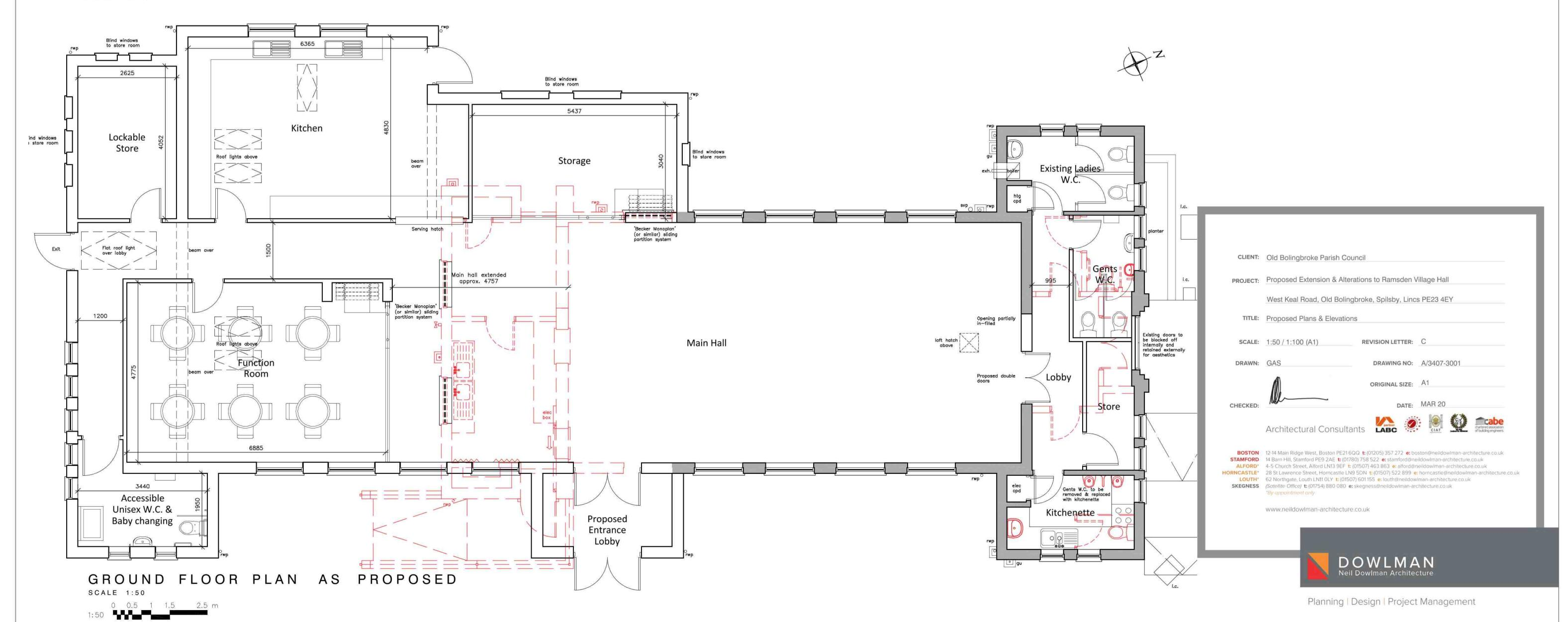




REAR (SOUTH) ELEVATION AS PROPOSED

SCALE 1:100





Design Copyright Reserved. This drawing and design is the property of Neil Dowlman Architecture Ltd. Written consent must be obtained from Neil Dowlman Architecture Ltd before copying or reproducing this drawing. Do not scale this drawing, use figured dimensions only. Contractors are responsible for taking and checking site and building dimensions before proceeding. Any discrepancy must be reported to Neil Dowlman Architecture Ltd immediately.

DATE: REVISION: DESCRIPTION: MADE BY: Floor plan layout revised following client review. GAS 12/05/20 Roof light arrangement revised & elevations updated to reflect. Amendments to scheme - enlarged plan & GAS 12/06/20 elevations to reflect GAS Amendments to plan 24/06/20

KEY:

— — Features to be removed / demolished

FRONT (NORTH) ELEVATION



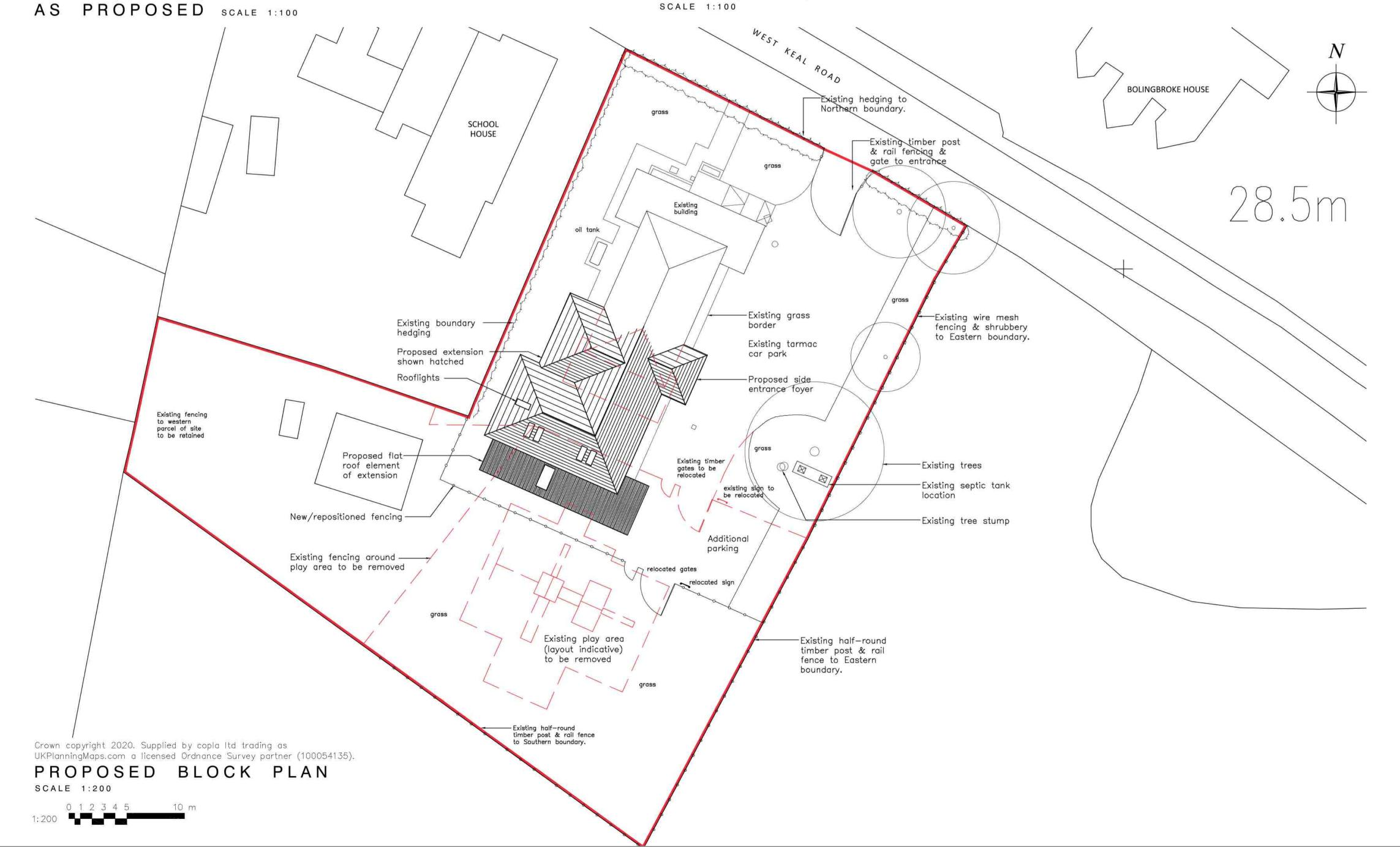
REAR (SOUTH) ELEVATION



SIDE (EAST) ELEVATION AS PROPOSED SCALE 1:100



SIDE (WEST) ELEVATION AS PROPOSED SCALE 1:100



Dowlman Architecture Ltd before copying or reproducing this drawing. Do not scale this drawing, use figured dimensions only. Contractors are responsible for taking and checking site and building dimensions before proceeding. Any discrepancy must be reported to Neil Dowlman Architecture Ltd immediately.

			15-20-4141-152
REVISION:	DESCRIPTION:	MADE BY:	DATE:
Α	Site boundary amended & rooflights updated.	GAS	12/05/20
В	Elevations & block plan updated to new scheme & site boundary amended.	GAS	16/06/20
С	West Elevation & block plan updated	GAS	24/06/20
D	Block plan updated to show more features, proposed car park extension & indicative location of play area etc.	GAS	30/06/20

## KEY:

— Features to be removed / demolished



REVISION: DESCRIPTION:

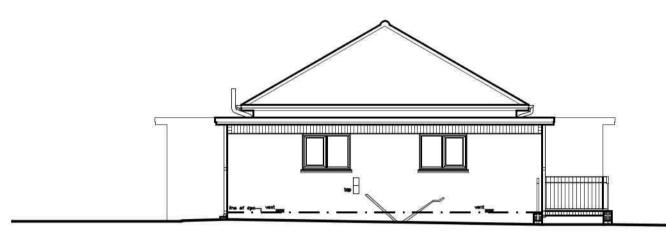


FRONT (NORTH) ELEVATION AS EXISTING SCALE 1:100

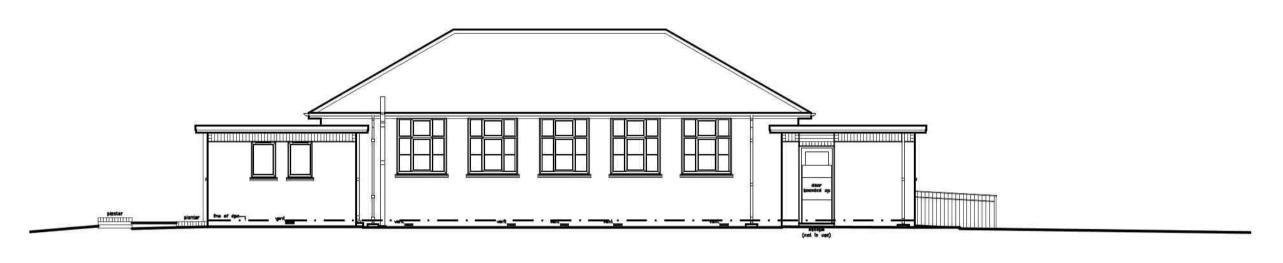




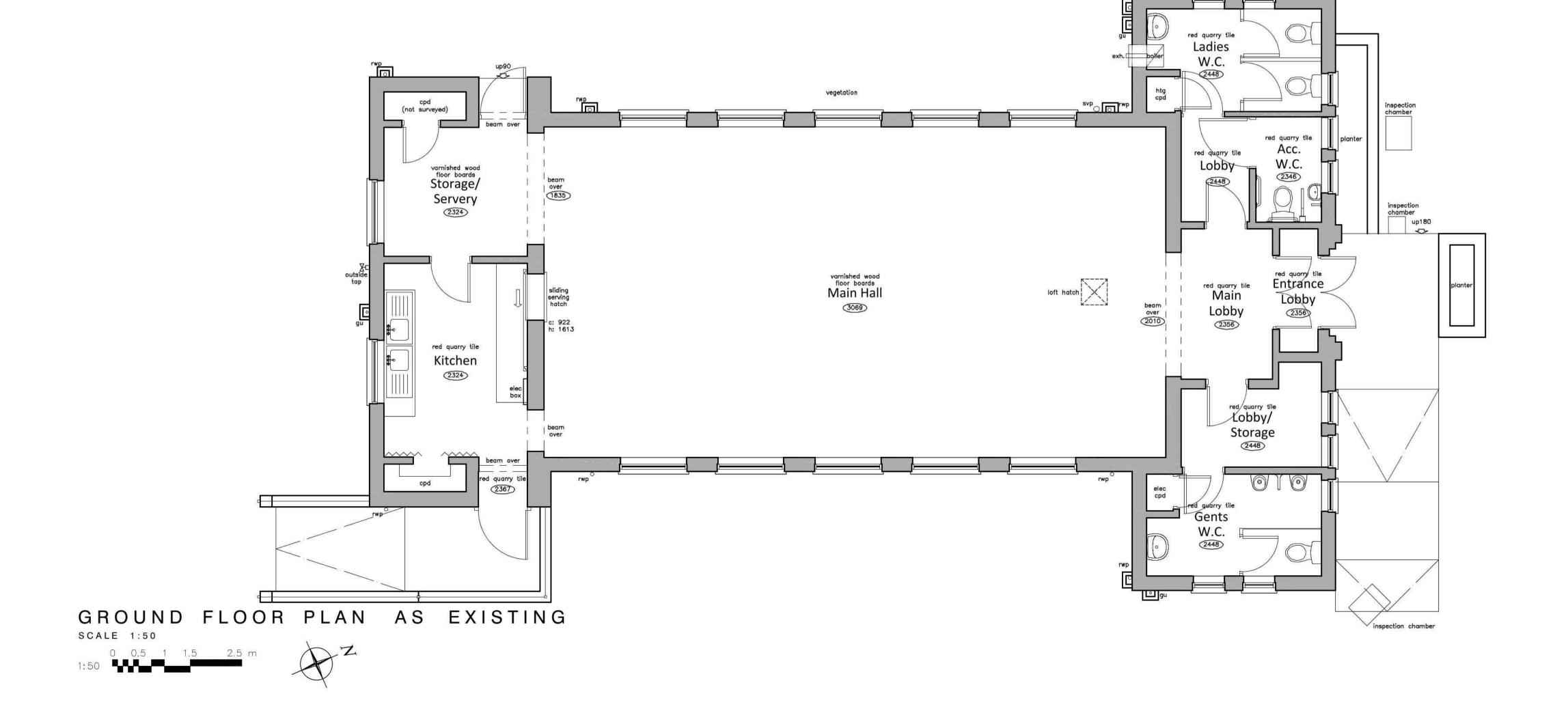
SIDE (EAST) ELEVATION AS EXISTING



REAR (SOUTH) ELEVATION AS EXISTING SCALE 1:100

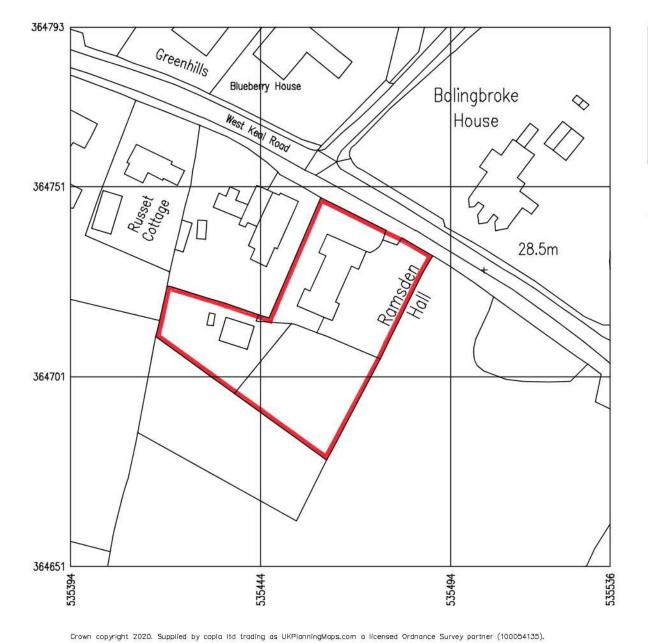


SIDE (WEST) ELEVATION AS EXISTING SCALE 1:100









LEGEND:

NOTES:

SITE BOUNDARY

INFORMATION SHOWN IS BASED ON ORDNANCE SURVEY MAPPING DATA.

BOUNDARY LINES ARE TAKEN FROM THE OUTSIDE EDGE - THE THICKNESS IS FOR GRAPHIC REPRESENTATION ONLY.

## SITE LOCATION PLAN SCALE 1:1000 0 51015 25 50 m

DESCRIPTION: MADE BY: GAS 16/06/20 Site boundary amended.

CLIENT:	Old Bolingbroke Parish Council		
PROJECT:	Proposed Extension & Alterations to Ramsden Village Hall		
	West Keal Road, Old Bolingbroke, Spilsby, Lincs PE23 4EY		
TITLE:	Site Location Plan		
SCALE:	1:1000 @ A3	REVISION LETTER: A	
DRAWN:	GAS	DRAWING NO: A3407-1001	
	<b>1</b>	ORIGINAL SIZE: A3	
CHECKED:	Architectural Consultants	Main (a) meabo	
BOSTON STAMFORD ALFORD' HORNICASTLE LOUTH' SKEGNESS	14 Barr HIU Stambar PF9 24F ± 10178(I) 758 522 et stamfantitracildoviman architecture.co.uk 4-5 Church Street. Afford LIN3 95F ± 101607 (4-5 835 et alfoudbiedloviman-architecture.co.uk 28 S1 awthore.of Simet. Mannastiri LIN5 DIN ± (00507) [23 99] et homastinitiganisidoviman airchitecture.co.uk		
	www.nelidowlman-architecture.co.	cas :	



Planning | Design | Project Management